

Transit Access Equity Analysis

VIA Service to Minority and Low-Income Populations

SA Area Foundation – SALSA Committee May 12, 2020



Equity Analysis

- Demographic Summary Table & Service Overview
- Title VI (Population) Access
- Household Access
- Employment Access
- Service Agency Access



Summary Table

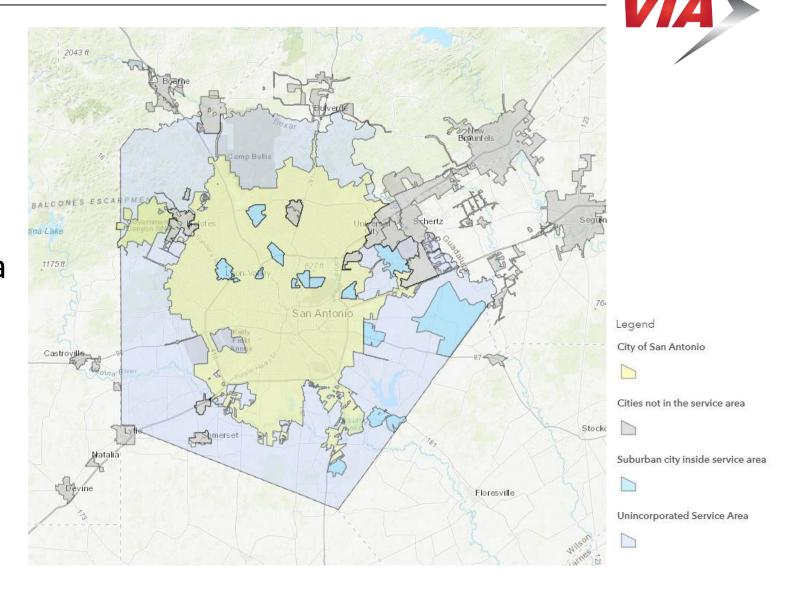
Population	Percent of total within quarter mile of VIA service
Total Population	65%
Minority Population	69%
Non Minority Population	53%
Low Income Population	77%
Non Low Income Population	61%
Household	Percent of total within quarter
	mile of VIA service
Households	66%
Zero Car Households	85%
Non Zero Car Households	65%
Employment	Percent of total within quarter
	mile of VIA service
Total Employment	81%
Low Wage Employment	85%
Non Low Wage Employment	80%

Sources:

US Census American Fact Finder Tables B01003, B03002, B25044, C17002 US Census LEHD On The Map 2017 Numbers based on the VIA Service Area

VIA Service Area

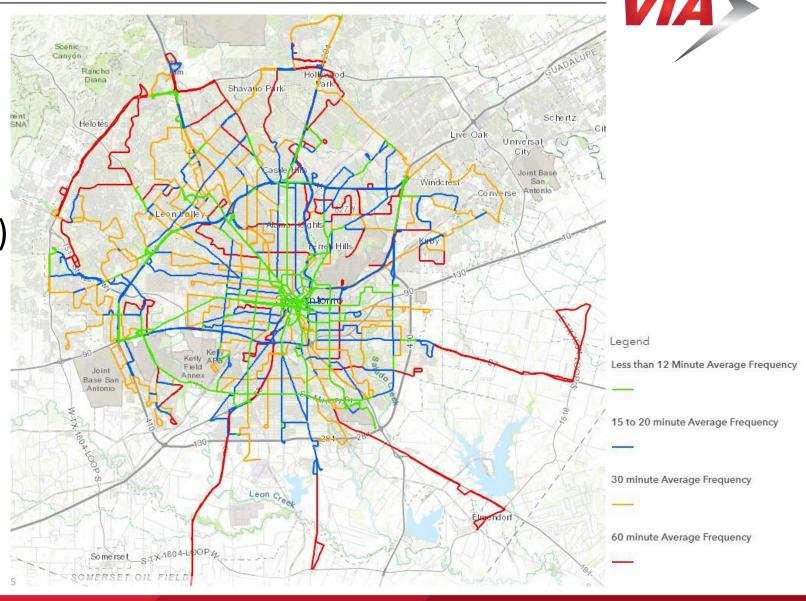
- 98% of Bexar County
- 1,226 square miles covering Bexar County and portions of Medina County



VIA Service Frequency

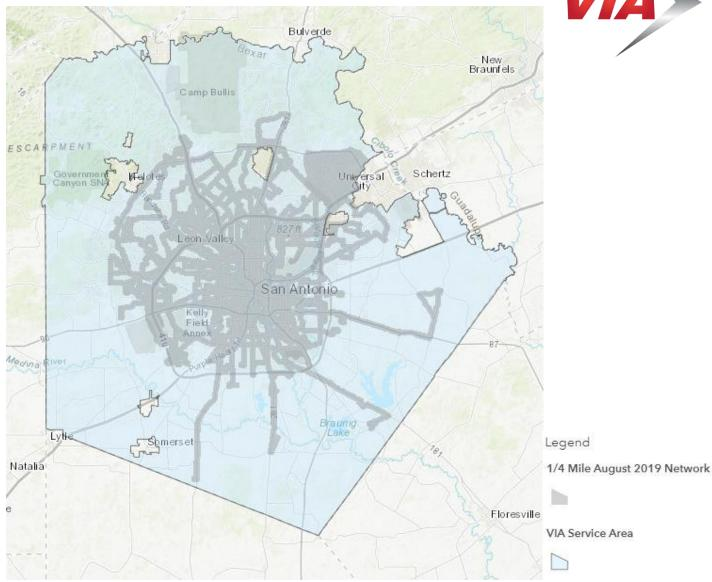
Analysis Categories (average peak frequency)

- Less than 12 minutes
- 15 20 minutes
- 30 minutes
- 60 minutes



Population

Sixty-five percent (65%) of the total population is within ¼ mile of VIA fixed route service and the VIA Link Zone



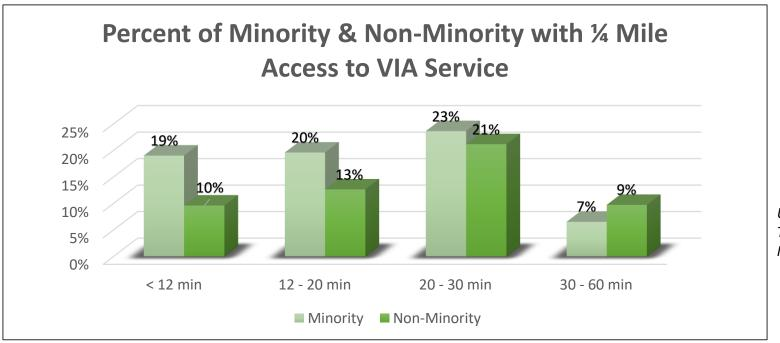


Title VI



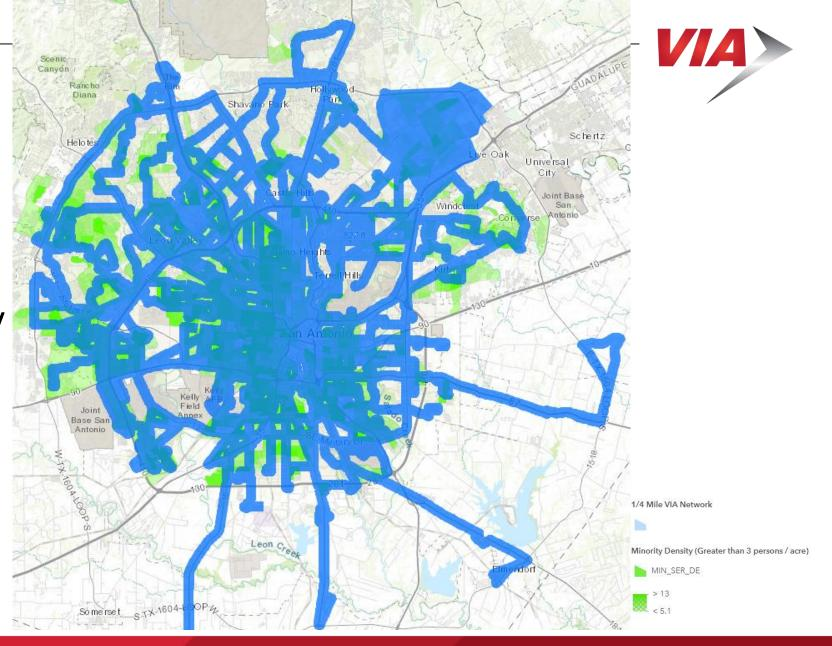
Minority & Non-Minority Population

- Sixty-nine percent (69%) of the total minority population is within ¼ mile of VIA fixed route service and the VIA Link Zone
- Fifty-three percent (53%) of the total population minus the total minority population is within ¼ mile of VIA fixed route service and the VIA Link Zone



US Census American Fact Finder Table B03002 & VIA August 2019 Network

Minority
Population Density
& ¼ Mile VIA
Coverage

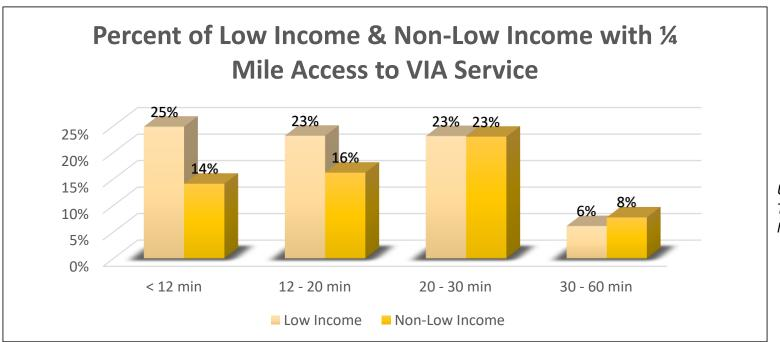


Title VI



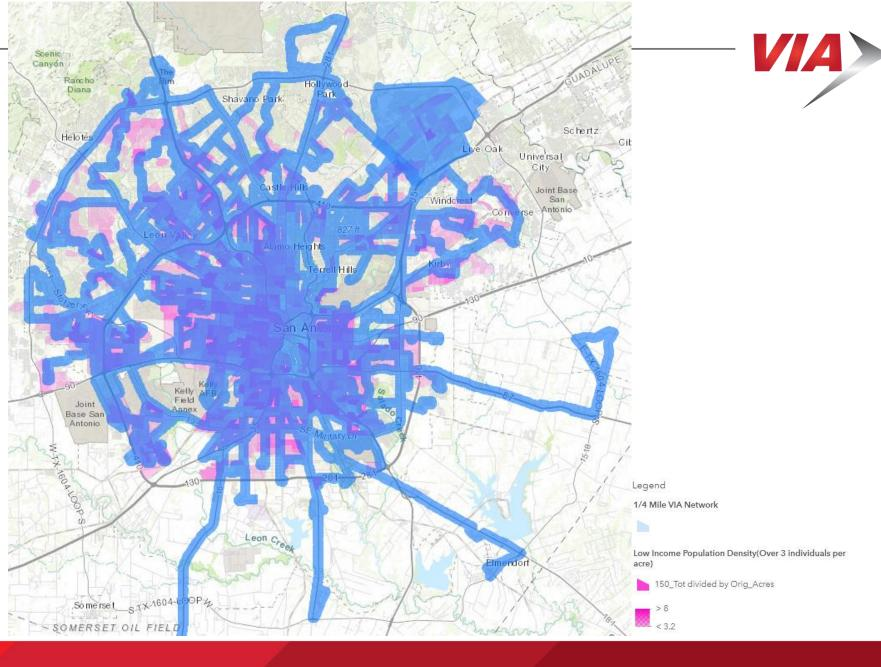
Low Income & Non-Low-Income Population

- Seventy-seven percent (77%) of the total low-income population is within ¼ mile of VIA fixed route service and the VIA Link Zone
- Sixty-one percent (61%) of the total population minus the low-income population is within ¼ mile of VIA fixed route service and the VIA Link Zone



US Census American Fact Finder Table C17002 & VIA August 2019 Network

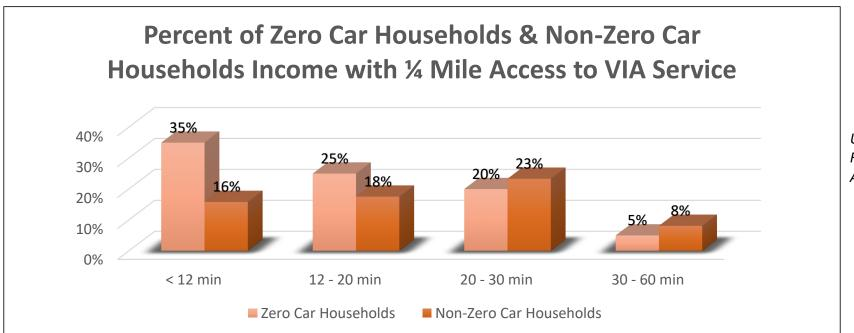
Low Income Population Density & 1/4 Mile VIA Coverage



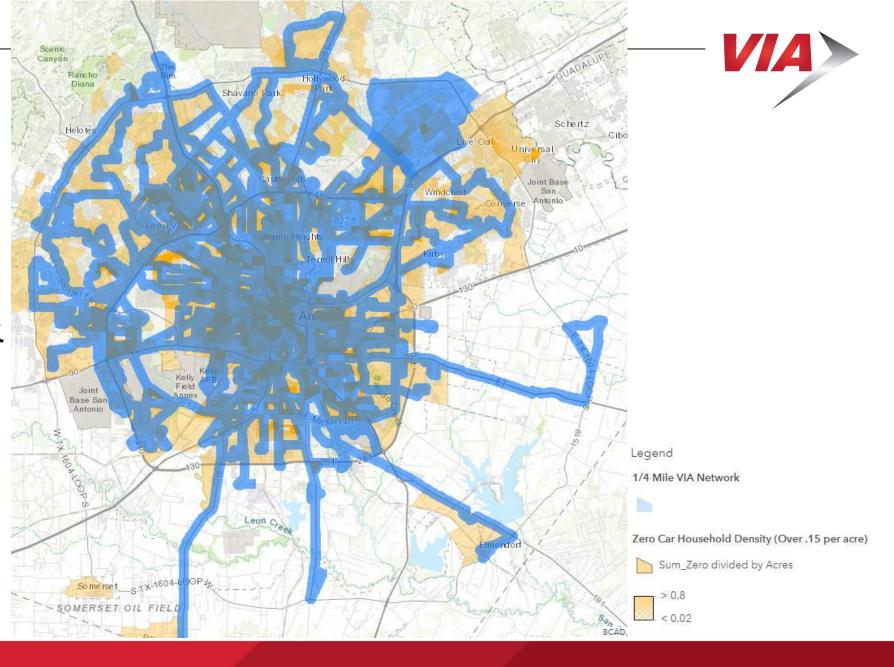


Zero Car Households

- Eighty-five percent (85%) of all zero car households are within 1/4 mile of VIA fixed route service & VIA Link Zone
- Sixty-five percent (65%) of the total households minus total zero car households are within 1/4 mile of VIA fixed route service & VIA Link Zone



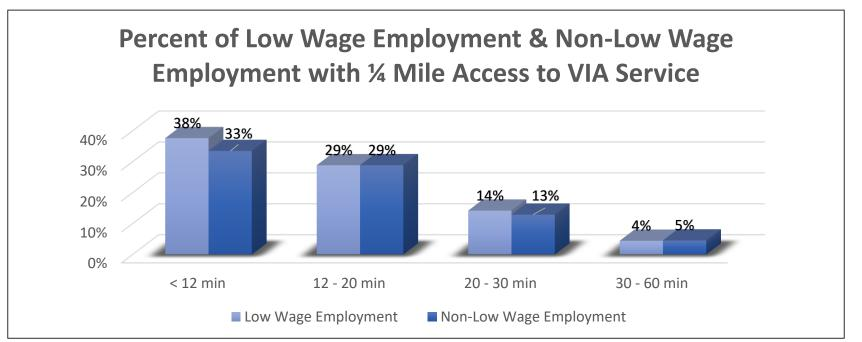
US Census American Fact Finder Table B24044 & VIA August 2019 Network Zero Car Households & ¼ Mile VIA Coverage



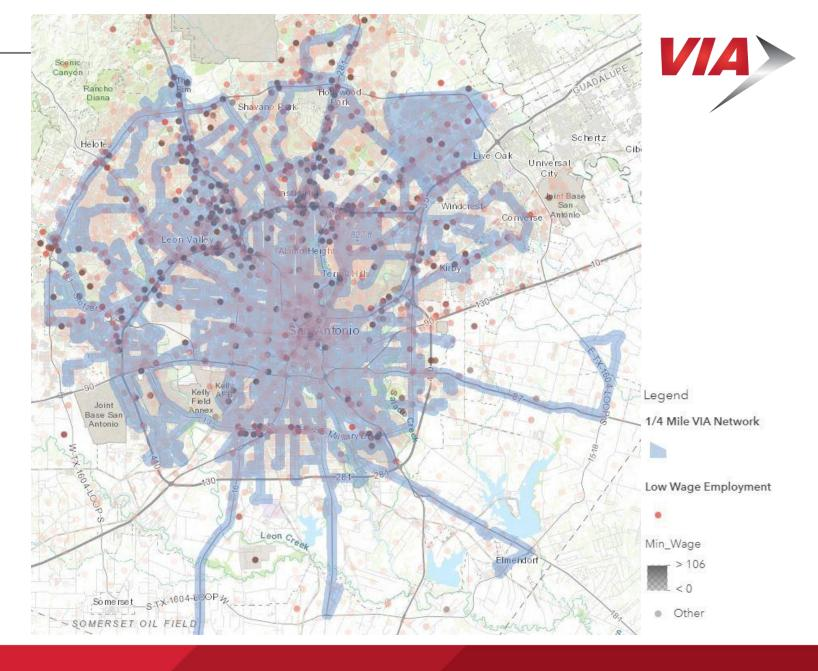


Low Wage Employment

- Eighty-five percent (85%) of low wage employment is within ¼ mile of VIA fixed route service & the VIA Link Zone
- Eighty percent (80%) of low wage employment is within ¼ mile of VIA fixed route service & the VIA Link Zone



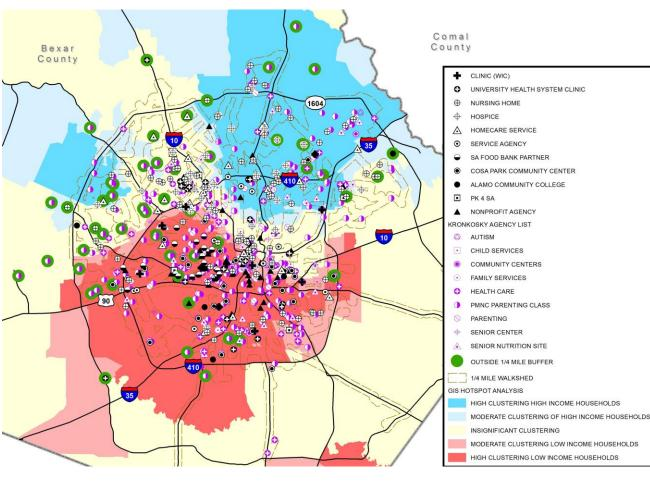
US Census LEHD "On The Map" 2017 & VIA August 2019 Network Low Wage Employment & ¼ Mile VIA Coverage





- 839 agencies in Bexar County that provide public services
- 93% (783) of agencies are within 1/4 mile of the VIA fixed route service & VIA Link Zone
- Examples of agencies include medical, assisted living, nonprofit, federal assistance, community centers, and educational agencies.

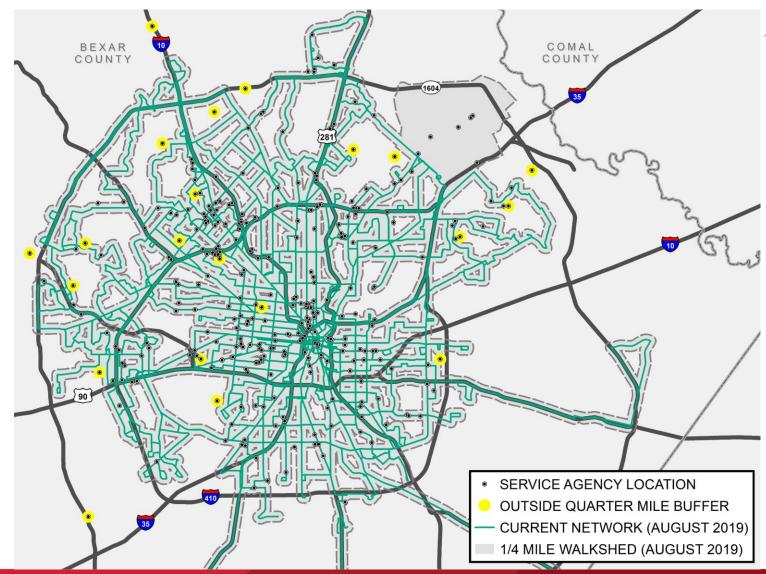




VIA>

Service Agency & VIA ¼ Mile Coverage

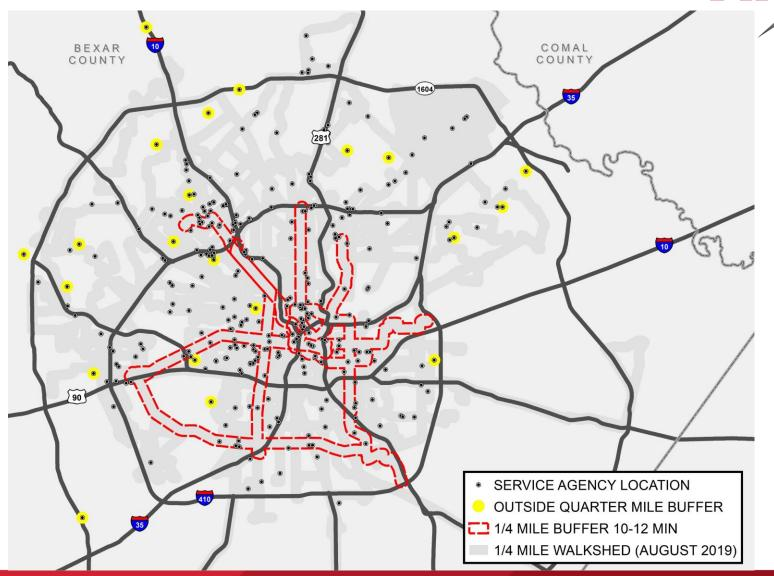
- The locations that are outside of the 1/4 mile are highlighted in yellow.
- 0.5 Miles Average distance of agencies outside 1/4-mile fixed route service & VIA Link Zone.



VIA

Service Agency Location & Less than 12 min Frequency

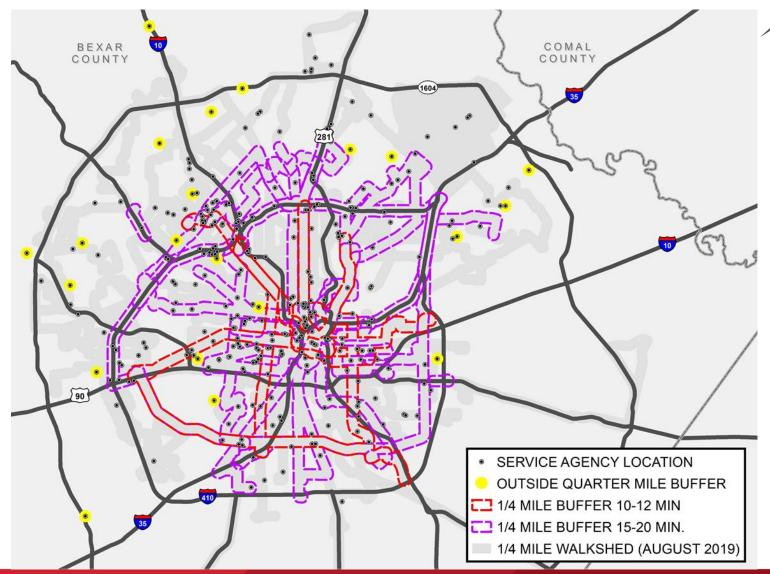
44% (368) within1/4 mile





Service Agency Location & Less than 20 min Frequency

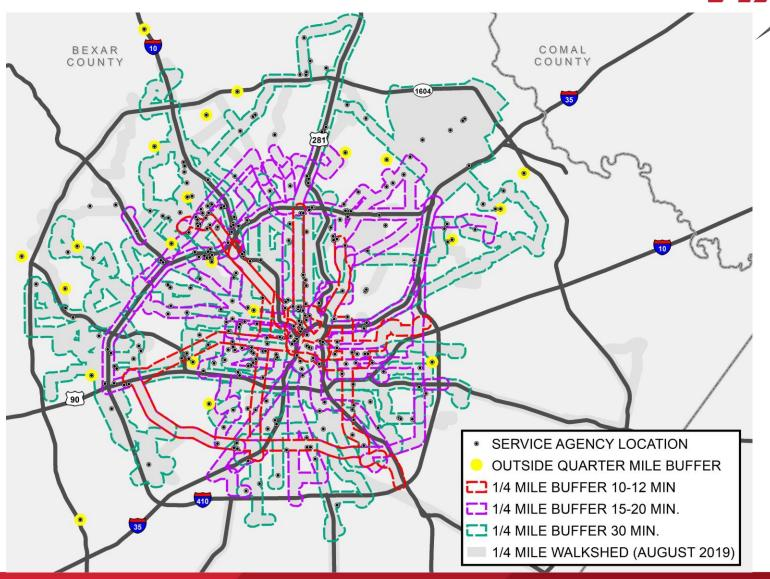
• 72% (602) within 1/4 mile





Service Agency Location & Less than 30 min Frequency

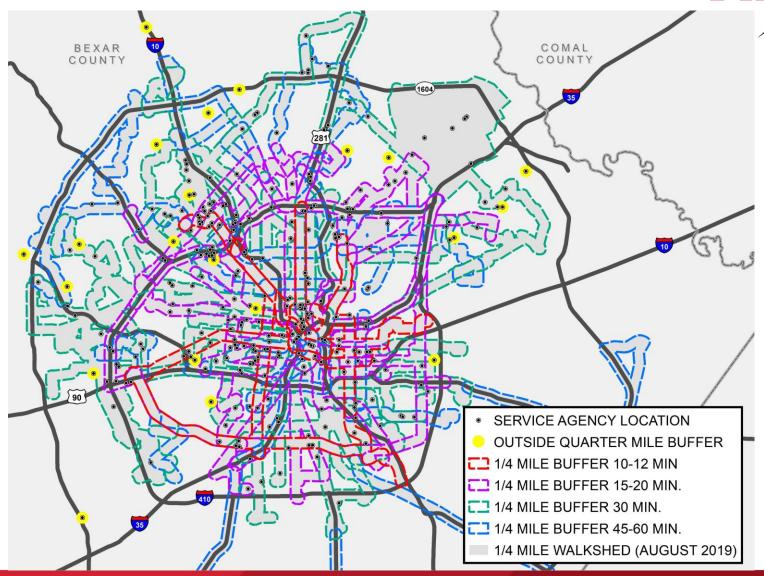
• 89% (750) within 1/4 mile





Service Agency Location & Less than 60 min Frequency

• 93% (783) within 1/4 mile





2019 – VIA Reimagined



Older Adults (Population over 65)

- 80% of older adults (65 & over) are within ½ mile of the VIA Network
 - 15% Access to 12 Minute Network
 - 31% Access to 20 Minute Network

*Assumes 2020 network using 2017 Data within a half mile



Thank you!